



Planning, Environment & Economy, Flintshire County Council, County Hall, Mold, Flintshire, CH7 6NF.

Chief Officer: Mr Andrew Farrow

Legend



Planning Application Site

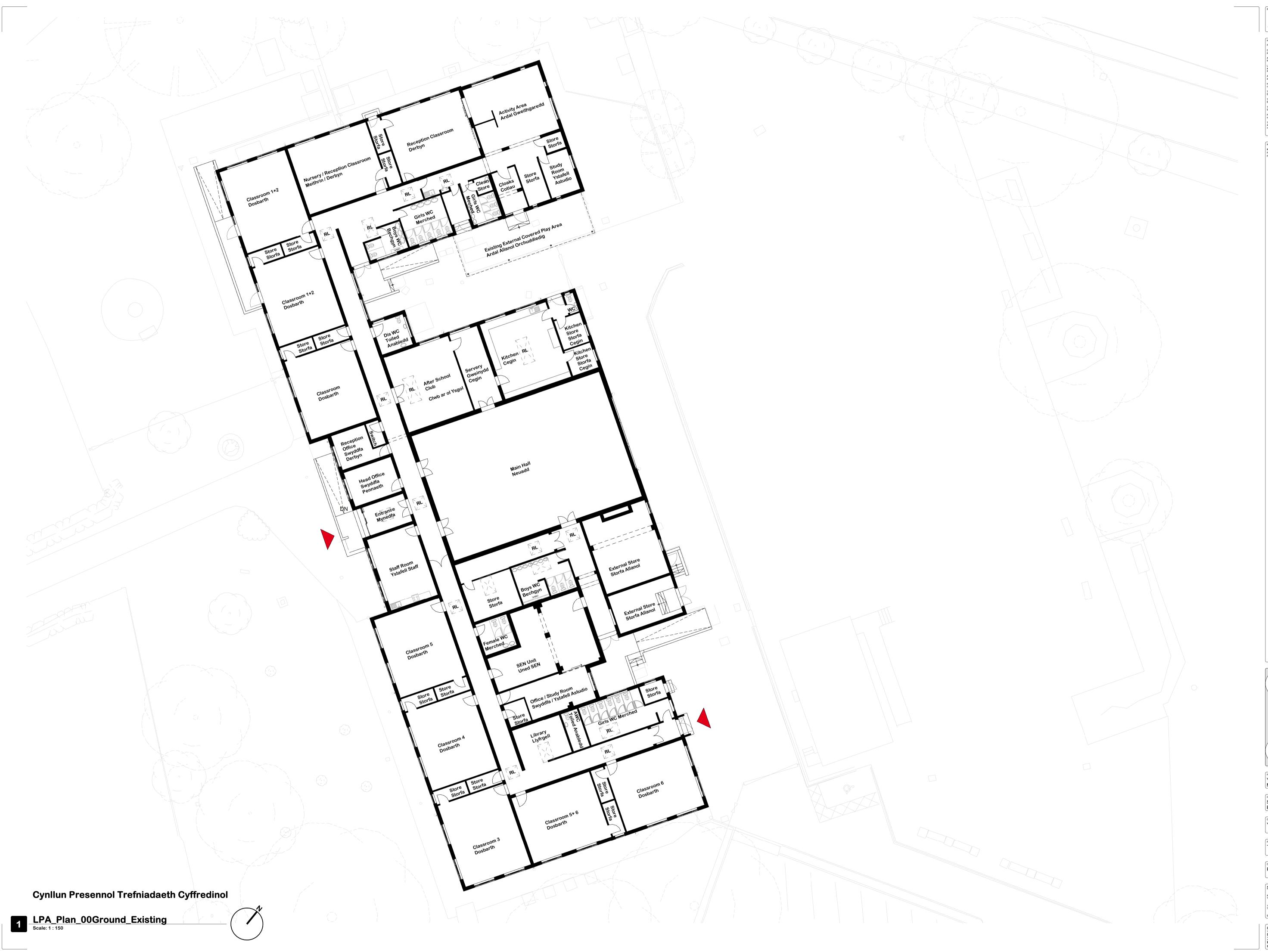


Adopted Flintshire Unitary Development Plan Settlement Boundary This plan is based on Ordnance Survey Material with the permission of the Controller of Her Majesty's Stationery Office. © Crown Copyright. Unauthorised reproduction infringes Crown Copyright and may lead to prosecution or civil proceedings. Licence number: 100023386.
Flintshire County Council, 2020.

Map Scale 1:2500

OS Map ref SJ 2363

Planning Application 61338





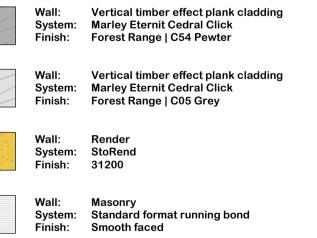
1 LPA_Elevation_North
Scale: 1:150

Drychiad Arfaethedig Gogledd



2 LPA_Elevation_South
Scale: 1:150

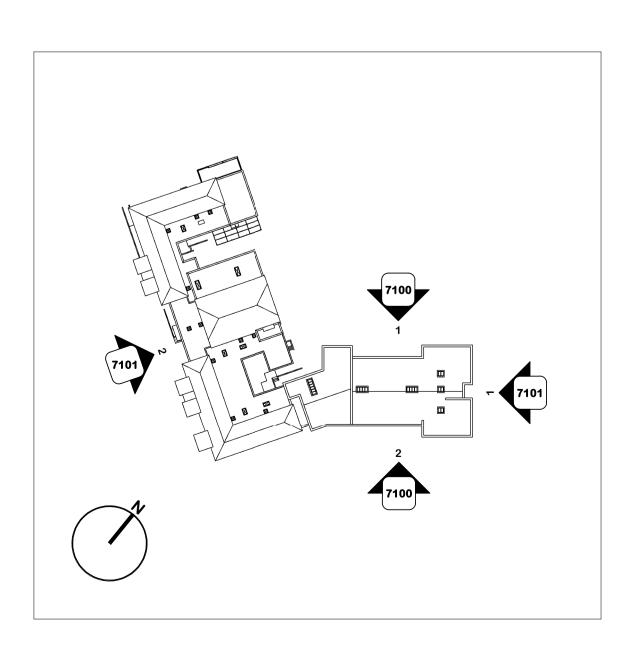
Drychiad Arfaethedig De

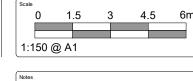



MATERIAL LEGEND

Wall: Polyester powder coated aluminium
System: Window / Door Flashing
Finish: RAL 1018 Zinc Yellow | RAL 4006 Traffic Purple RAL 6002 Leaf Green | RAL 5015 Sky Blue

Window: Polyester powder coated aluminium
System: Mullions, Frames & Panels
Finish: Match Cladding





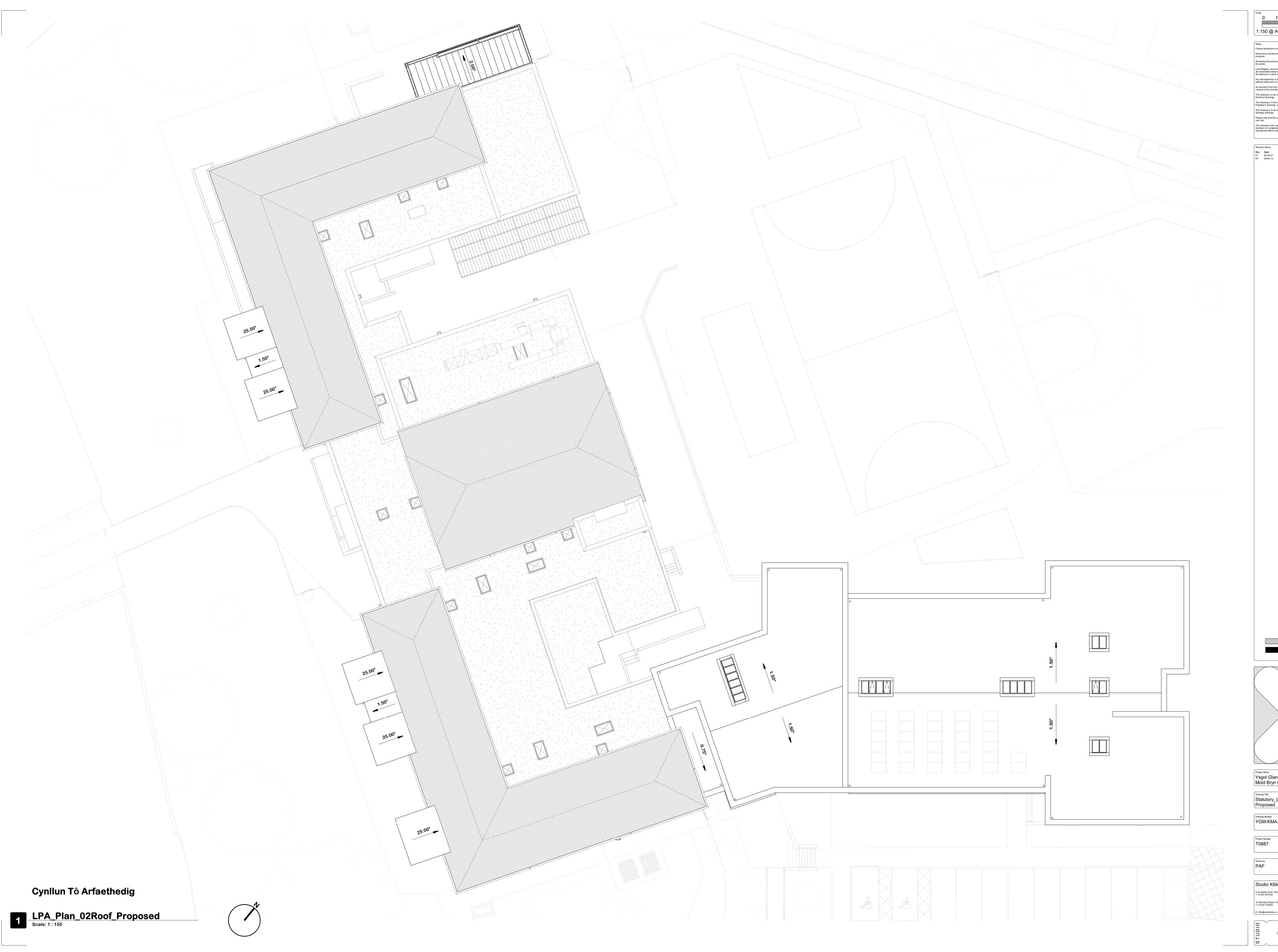


Ysgol Glanrafon Mold Bryn Coch Lane Statutory_LPA_Elevation_Proposed_

Orawing Number
YGM-KMA-ZZ-ZZ-DR-A-7100


T0887 Status A3 | Planning P2 PAF Authorised by SJH Date 20-04-27

Studio KMA 4 Cromwell Court | Brunswick Street | Oldham | OL1 1ET T: 01457 873163 10 Nicholas Street | Chester | CH1 2NX T: 01244 478505



This drawing is to be read in conjunction with the relevant Fire Safety Strategy drawings.

Existing Phase Proposed Phase



Project Name
Ysgol Glanrafon
Mold Bryn Coch Lane

Drawing Number
YGM-KMA-ZZ-ZZ-DR-A-7006

Studio KMA



1 LPA_Elevation_East
Scale: 1:150

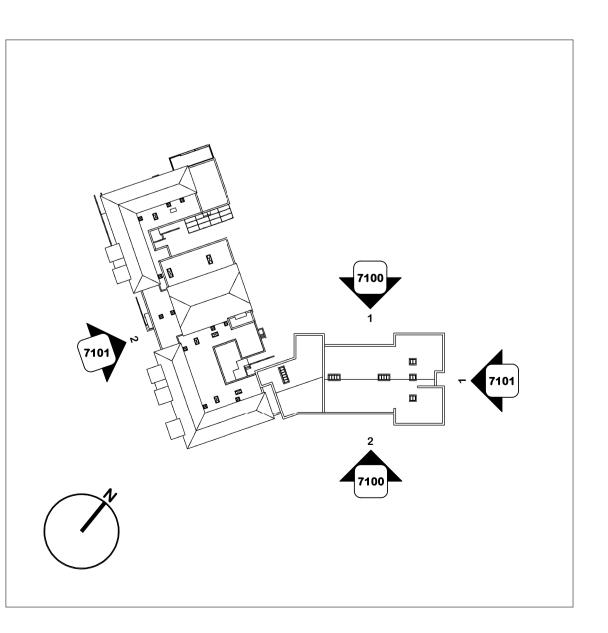
Drychiad Arfaethedig Dwyrain




2 LPA_Elevation_West
Scale: 1:150

Drychiad Arfaethedig Gorllewin







Figured dimensions are to be used in all case.

Dimensions should not be scaled from drawing unless for planning application purposes.

All existing dimensions should be checked on site before commencement of the works.

Land Registry and ownership boundaries are produced by Studio KMA using all reasonable endeavours. Studio KMA cannot be held responsible for scale dicrepancies in plans supplied by others.

Any discrepancies in dimensions should be clarified with the Architect at the address below prior to commencement of the works.

No deviation from this drawing will be permitted without the prior written consent of the Architect.

This drawing is to be read in conjunction with all the relevant Mechanical and Electrical drawings.

This drawing is to be read in conjunction with the relevant Structural Engineer's drawings, structural calculations and recommendations.

This drawing is to be read in conjunction with the relevant Fire Safety Strategy drawings.

Please note that the use of any quantification data is done so at the users own risk.


This drawing is the copyright of Studio KMA and to be returned to the Architect on completion of the contract. The drawing should not be reproduced without the written permission of Studio KMA.

This drawing must be printed in colour to be read correctly

 Rev. Date
 Revision Description
 Drawn
 Checked

 P1
 20-04-27
 First issue of drawing
 PAF
 SJH

 P2
 20-05-12
 Updates for planning
 PAF
 SJH



Ysgol Glanrafon
Mold Bryn Coch Lane

Drawing Title
Statutory_LPA_Elevation_Proposed_

Drawing Number
YGM-KMA-ZZ-ZZ-DR-A-7101

 Project Number
 Status
 Revision

 T0887
 A3 | Planning
 P2

 Drawn by
 Authorised by
 Date

 PAF
 SJH
 20-04-27

Studio KMA

4 Cromwell Court | Brunswick Street | Oldham | OL1 1ET
T: 01457 873163

10 Nicholas Street | Chester | CH1 2NX
T: 01244 478505

To 1044 478505
E: info@studiokma.co.uk www.st